Migrations and Conservation Implications of Post-Nesting Green Turtles from Gielop Island, Ulithi Atoll, Federated States of Micronesia^{*}

STEVEN P. KOLINSKI¹, JENNIFER CRUCE^{2,†}, DENISE M. PARKER³, GEORGE H. BALAZS⁴, RAYMOND CLARKE¹

¹NOAA, Inouye Regional Center, National Marine Fisheries Service, Pacific Islands Regional Office, 1845 WASP Boulevard, Building 176, Honolulu, Hawaii, 96818 USA

²Ulithi Marine Turtle Program, Oceanic Society, Falalop Ulithi Post Office, Colonia, Yap, Federated States of Micronesia 96943

³Joint Institute for Marine and Atmospheric Research, University of Hawaii, NOAA 2032 Southeast Oregon State University Drive, Newport, Oregon 97365 USA

⁴NOAA, Inouye Regional Center, National Marine Fisheries Service, Pacific Islands Fisheries Science Center, 1845 WASP Boulevard, Building 176, Honolulu, Hawaii 96818 USA

Abstract— Post-nesting migrations of thirteen green turtles tagged at Gielop Island, Ulithi, Yap State, Federated States of Micronesia, were tracked by satellite transmitters in 2005-2007. Eight of the turtles traveled west to the Philippines with an average distance of 2600 km. One turtle migrated nearly 6000 km through Philippines and Vietnamese waters to Malaysia, and three migrated north to Japan. Consistent site transmissions exceeding 30 days suggest turtles had reached their feeding destinations. Results of satellite tracking data indicate substantial green turtle resource connectivity between Gielop Island nesting areas and Philippine and Japan feeding habitats, in support of previous flipper tag recoveries. Satellite telemetry offers the advantage of real time monitoring of turtle movements and migration, enhancing opportunities for public education and international cooperation in resource conservation and management.

Introduction

In Ulithi Atoll, Yap State, Federated States of Micronesia, green turtles (*Chelonia mydas*) are legally used as a protein-rich food source and have considerable cultural and natural resource value. Historically, Ulithi's traditional resource managers regulated access to and harvesting of green turtles on Ulithi islands by limiting access to sites where they predominantly nest (Lessa 1984). Gielop Island (Fig. 1) hosts the highest known concentrations of Ulithi's nesting turtles. In 1991, more than 400 turtles were tagged at Gielop (Kolinski 1995). Numbers tagged from 2005 through 2013 exceeded 400 turtles annually (Cruce, unpubl. data), suggesting Gielop and adjacent islands may constitute the largest remaining green turtle rookery within Micronesia.

Although resident turtles occur in Yap State waters (Kolinski, unpubl. data), most green turtles observed at Ulithi appear seasonally for nesting. Until recently, recovery of metal flipper tags provided the only means of identifying potential feeding areas for Ulithi's nesting turtles (Kolinski 1995; Miyawaki et al. 2000). Information provided by metal tag recoveries can be valuable and

^{*} Citation: Kolinski, S.P., J. Cruce, D.M. Parker, G.H. Balazs & R. Clarke. 2014. Migrations and Conservation Implications of Post-Nesting Green Turtles from Gielop Island, Ulithi Atoll, Federated States of Micronesia. *Micronesica* 2014-04, 9 pp. Published online 16 Jan 2015. uogedu.siteprotect.net/up/micronesica/2014.

Open access; Creative Commons Attribution-NonCommercial-NoDerivs License.

[†] Corresponding Author, present address: U.S. Fish and Wildlife Service, Guam National Wildlife Refuge, P.O. Box 8134 MOU-3, Dededo, Guam 96929 USA, *email: jencruce@gmail.com*

relatively inexpensive to achieve. However, large numbers of turtles need to be tagged to enhance the likelihood of tag recoveries, and uncertainty remains regarding migration routes taken to reach final feeding destinations.

In the Pacific, satellite telemetry is being used to better understand turtle migration paths, feeding grounds and resource connectivity (Balazs 1994; Balazs & Ellis 2000; Craig et al. 2004; Hatase et al. 2002, 2006; Limpus & Limpus 2001; Luschi et al. 2003; Polovina et al. 2006; Whiting et al. 2007; Parker et al. 2009), to help manage human-turtle interactions (Hays et al. 2003; but see Chaloupka et al. 2004; Kennett et al. 2004; Polovina et al. 2004, 2006) and to further promote turtle conservation through public education. Such satellite tagging efforts were extended to Ulithi Atoll, with results reported herein from 2005 through 2007.

Methods

STUDY AREA

Gielop is an uninhabited island located in a small atoll locally referred to as Meteral, approximately 15 km east of Ulithi Atoll in Yap State, Federated States of Micronesia (Fig. 1; 9°56.837' N; 139°54.591' E). The island is roughly 0.07 km² in size and consists of a densely vegetated interior rimmed by coarse-grained sand and coral rock. Meteral and a nearby sub-marine ridge system support a cluster of five small islands just outside Ulithi Atoll that are traditionally referred to as "turtle islands". Gielop has been observed by indigenous people of Ulithi to host the largest numbers of green turtles nesting within the "turtle islands" region.

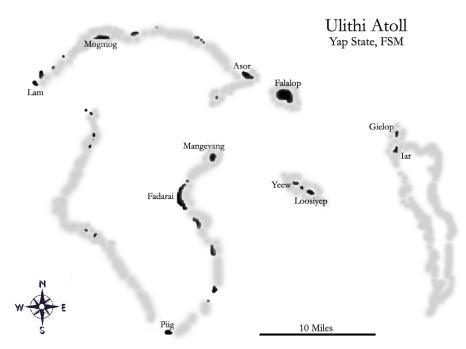


Fig. 1: Illustration of Ulithi Atoll, Yap State, Federated States of Micronesia (FSM).

SATELLITE TRANSMITTER DEPLOYMENT

Thirteen (13) Telonics ST-20 model A-1010 ARGOS-linked satellite transmitters (duty cycle 12 hr on, 48 hr off) were deployed on nesting green turtles in August 2005 (1), August 2006 (6), and August 2007 (6). Turtles were identified by two Titanium flipper tags and selected based on monitoring records that indicated turtles had nested multiple times to minimize damage to transmitters during internesting intervals. Transmitters were attached safely and securely with polyester resin and fiberglass to turtle carapaces using protocols described in Balazs et al. (1996) with slight modifications in 2005 to accommodate heavy rains and high humidity, which included using low heat to expedite the drying process. Mean turtle size was 105 cm curved carapace length (range 100–107 cm). All turtles appeared in excellent health prior to and during release.

Geographic positions of turtles and estimates of location accuracy were provided by Argos (CLS-America, Inc. 2007). Dive and temperature data were not collected. Turtle movements were determined by plotting the single, most accurate rated position (geographic coordinates) for each transmission cycle when available, with position data closest to noon being selected when multiple positions of "equivalent" accuracy existed. Location-accuracy classifications were based on positions of receiving satellites and the quantity of transmissions they received (CLS-America, Inc. 2007). Travel distances were measured in ESRI ArcMap[®] along plotted migration pathways with origin and destination site retention data removed. Mean travel speed was estimated along each migration pathway from date and point of rookery area departure to first point and date of arrival at presumed feeding grounds.

Results

Satellite-tagged turtles remained in the Ulithi region up to 37 days following tag deployment. Eight turtles migrated westward to the Philippines, one traveled an extended route through Philippine and Vietnamese waters to Malaysia, and three migrated north to Japan (Figs. 2, 3, 4). On average, these turtles traveled 2948 km at a rate of 50 km day⁻¹ with transit times ranging from 41 to 110 days. The Malaysia-bound turtle traveled nearly 6000 km (Table 1). All tracked migrations led to coastal habitats. Consistent localized transmissions for periods exceeding 30 days suggest these turtles had reached destined feeding areas (Parker et al. 2009; Shaver et al. 2013). One turtle, named Malomel (ID #: 22181), did not depart the Ulithi region during 37 days of active transmission and may have continued to nest prior to migration (Table 1).

Discussion

Satellite telemetry suggests the Philippines and Japan are prominent feeding regions for green turtles that nest at Gielop Island, which is consistent with recoveries of flipper tags applied to turtles at Gielop in 1991 and 2009 (Table 2) (Kolinski 1995; Cruce, unpubl. data). The recent tracking and tag recoveries indicate that coastal habitats are scattered throughout the Philippines. including sites in the Sulu Archipelago close to the Philippines and Malavsia Turtle Island Heritage Protected Area (Document 2002), a prominent green turtle foraging and nesting region. Our telemetry also expands current knowledge of Yap State's international resource connectivity with inclusion of a turtle feeding area off peninsular Malaysia. These areas in Australasia appear to support a mix of genetically distinct green turtle populations (Dethmers et al. 2006). To date, postnesting turtles in Yap State fitted with flipper tags and satellite transmitters have been recovered or tracked locally within Yap State and the Republic of Palau, and fairly distant in the Marshall Islands, Papua New Guinea (south across equatorial currents), Japan, Malaysia and the Philippines (Cruce, unpubl. data; Kolinski 1995; Miyawaki et al. 2000). Although data remain limited, green turtles from rookeries surveyed in western Yap State (Ngulu Atoll and Gielop Island) appear to migrate mainly to Philippine feeding areas. Recoveries of tags applied to turtles at eastern rookies (Olimarao and Elato Atolls) are less numerous and do not display a dominant foraging area pattern

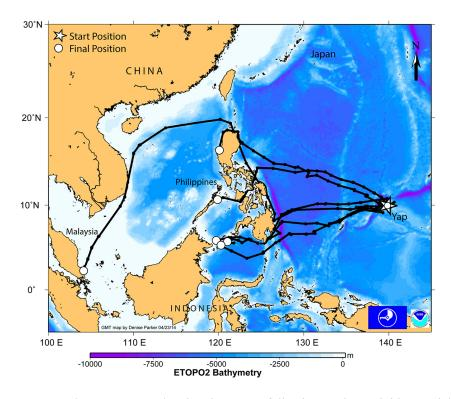


Fig. 2: 2005 and 2006 green turtle migration routes following nesting activities at Gielop Island as indicated by satellite telemetry.

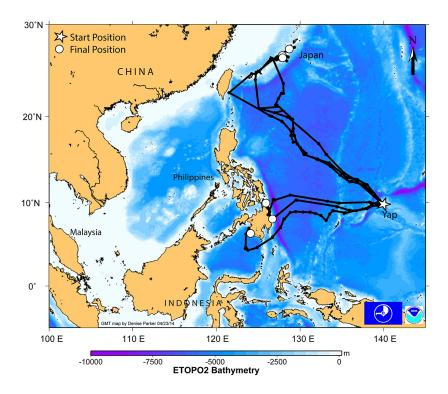


Fig. 3: 2007 green turtle migration routes following nesting activities at Gielop Island as indicated by satellite telemetry.

with localized or national concentration (see Tables 1 & 2; Kolinski 1995; Cruce unpubl. data).

Prolonged tracking of post-nesting turtles at apparent feeding grounds is critical to elucidating regions of potential residence. Site fidelity to specific feeding areas has been displayed by green turtles in Hawaii and Australia (Balazs and Chaloupka 2004; Limpus et al. 1992). However, there has been some suggestion that some migrating green turtles may pause to feed en route to resident feeding areas (Cheng 2000). Although one indirect migration route was observed, with a path west to the southern Philippines, north around the Philippines, then west and south through Vietnamese waters to Malaysia (Fig. 2), none of the turtles tracked from Gielop Island displayed evidence of prolonged pauses en route to their presumed feeding destinations. The satellite transmissions terminated so any substantial distances further traveled by these turtles, if they occurred, remain unknown. However, localized transmissions exceeding 30 days prior to signal termination indicate a potential importance of each coastal area identified to individual turtles and to the breeding population as a whole.

Our satellite tracking data clearly suggest that turtles nesting at Gielop Island use habitats on an international scale. In Ulithi, the migration information has greatly enhanced public interest in turtle research at Gielop Island, expanding opportunity for education and new views on conservation and management. Regionally, information on the migrations has been shared and formed some basis for discussion between Philippine, Malaysia, Japan and Federated States of Micronesia fisheries representatives. These informational outreach efforts should be broadened to include countries where exclusive economic zones were transited (Republics of Palau and Vietnam), particularly in relation to minimizing potential fisheries interactions. Additional research and outreach is needed to enhance our understanding and management of turtles as an international resource (Blumenthal et al. 2006; Kolinski 1995). Both the turtles and those who depend on them will benefit from collective resource stewardship in habitats highlighted by our migration data.

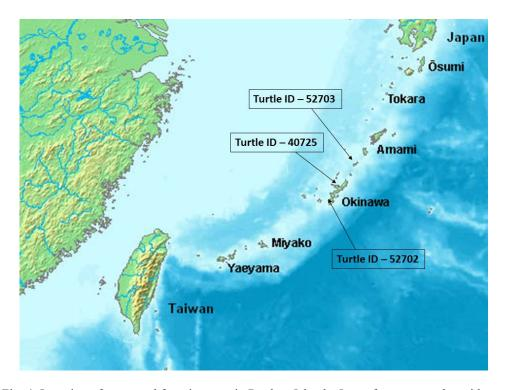


Fig. 4: Location of presumed foraging area in Ryukyu Islands, Japan for green turtles with turtle ID: 52703, 40725, and 52702.

Turtle	Date	CCL	Total	Maximum	Travel	Estimated	Presumed	*Trans.
ID	Tagged	(cm)	Trans.	Days in	Distance	Speed	Foraging Area	Days Post -
			days	Transit	(km)	(km day ⁻¹)		Arrival
53744	5 Aug. 2005	102	141	47	2475	53	Tawi-tawi Island, Sulu Archipelago, SW PPI	72
22278	4 Aug. 2006	104	109	44	2672	60	Pearl Bank, Sulu Archipelago, SW PPI	65
4807	4 Aug. 2006	100	150	42	2501	60	Cambingaan Island, Sulu Archipelago, SW PPI	86
22279	5 Aug. 2006	103	205	54	2639	49	Dumaran Island, Palawan, W PPI Sibu Islands, Sibu	151
4240	5 Aug. 2006	103	279	106	5940	56	Archipelago, SE Malaysia	148
4802	6 Aug. 2006	107	88	43	2636	61	Lingayen Gulf, Luzon, NW PPI	31
22181	6 Aug. 2006	103	37	n/a	n/a	n/a	Unknown	n/a
52700	8 Aug. 2007	111	215	110	2880	26	Panducan Island, Sulu Archipelago, SW PPI	90
52701	6 Aug. 2007	100	246	41	1905	46	Poneas Island, Surigao Del Norte, SE PPI	204
52702	3 Aug. 2007	105	394	93	3346	36	Okinawa Island, Ryukyu-Islands, Japan	301
52703	4 Aug. 2007	110	400	63	2783	44	Okinoerabu Island (Amami Islands), Ryukyu- Islands, Japan	337
52704	4 Aug. 2007	105	151	66	2519	38	Palimbang, Sultan Kudarat, SW PPI	85
40725	6 Aug. 2007	114	202	43	3085	72	Kouri Island (Okinawa Islands), Ryukyu- Islands, Japan	150
Averag	e:	105	215	63	2948	50	, • u / u ··	143

Table 1. Migration data for post-nesting green turtles fitted with satellite tags at Gielop Island in 2005, 2006 and 2007. Shaded areas on the table indicates the turtle was located in or near a marine protected area. CCL = curved carapace length; Trans. = satellite tag transmission; *Transmissions from presumed feeding areas, n/a = not applicable, PPI = Philippines.

Original	Original	Tag numbers	Location	Approx.	Time since
Date	Island	(RF/LF/PIT Tag)	(Island)	Distance (km)	last sighting
Tagged	Tagged		Resighted	,	(days/date)
7/9/92	Ngulu	R3208/R3210	Camarines	1690	84
	Atoll		Norte, PPI		
7/14/92	Ngulu	R3220/R3221	Tawi-tawi,	2020	< 217
	Atoll		PPI		
2/29/91	Gielop	RMTP 641	South	1700	212
	Island		Cotabato, PPI		
7/30/91	Gielop	RMTP 704	Yap Island,	170	544
	Island		Yap State		
5/27/91	Gielop	RMTP 789	Majuro Island,	3410	< 239
	Island		Marshall		
			Islands		
5/21/91	Gielop	RMTP 807	Camarines	1950	139
	Island		Norte, PPI		
8/01/91	Gielop	RMTP 885	Masbate, PPI	1840	279
	Island				
6/04/91	Gielop	RMTP 898/P121	Northern	1650	< 257
	Island		Samar, PPI		
7/03/91	Gielop	RMTP 912	Suriago Del	1550	530
	Island		Norte, PPI		
5/14/90	Olimarao	X534/X535	Woleai Atoll,	200	912
	Atoll		Yap State		
8/02/92	Elato Atoll	R4048/R4049	Kavieng, PNG	1270	171
7/15/92	Elato Atoll	R4051/R4052	Woleai Atoll, Yap State	230	73
8/10/92	Elato Atoll	R4076/R4077	Quezon, PPI	2760	384
6/06/08	Gielop	R36975/R36974	Peleliu, Palau		536
7/16/09	Gielop	R45375/R41475	Palawan, PPI		109
6/18/09	Gielop	R45669/R45670/4B11172964	Lorengau,	1578	427
			Manus Island, PNG		
	Barangay Porac,	PH6236/PH6237/4A1065E0A	Gielop	2245	~2893
2001	Botolan,				
	Zambales,				
	PPI				
2002	Lihiman	P3703/P3704/4A2F0C3E4B	Gielop	2020	~2615
	Island,		1		
	Tawi-tawi,				
	PPI				
2009	Yaeyama	3575/R45628/R45629	Gielop	2305	~96
	Islands,		-		
	Japan				

Table 2: Metal tag returns associated with turtle monitoring activities in Yap State from 1991 (see Kolinski 1995) to 2009. PPI = Philippines, PNG = Papua New Guinea.

Acknowledgements

We thank the Ulithi community, Yap State Government (Andy Tafileichig and Mike Hasurmi), the Yap Community Action Program (Charles Chieng, Venessa Fread and Lorenti Seriakmal), The Oceanic Society, and the United States Peace Corps for their technical, logistic and cultural support that allowed this work to proceed. Venessa Fread, Mike Guar, Garrett Johnson, Wences Laus, Michael Lingelmar, Eddy Liyer, Xavier Maigul, Lawrence Mal, Benjamin Malpuluw, Miki Marilyor, Alexander Sau, Lorenti Seriakmal, Albert Suwel, Victor Thawalmara, Chris Uwethol, Alfred Yangolug and Jimmy Yorol provided field assistance. Robert O'Conner provided GIS assistance. Thanks to Mike McCoy, Stacy Kubis, Bud Antonelis, and Audrey Rivero for comments that improved the manuscript. Satellite tag deployment was supervised and funded by the National Marine Fisheries Service, Pacific Islands Regional Office in conjunction with the Pacific Islands Fisheries Science, Center Marine Turtle Research Program.

References

- Balazs G.H. 1994. Homeward bound: satellite tracking of Hawaiian green turtles from nesting beaches to foraging pastures. In: B.A. Schroeder & B.E. Witherington (Comps.) Proceedings of the thirteenth annual symposium on sea turtle biology and conservation. U.S. Department of Commerce, NOAA Technical Memorandum NMFS-SEFSC-341, pp. 205-208.
- Balazs G.H. & M. Chaloupka. 2004. Spatial and temporal variability in somatic growth of green sea turtles (*Chelonia mydas*) resident in the Hawaiian Archipelago. Marine Biology 145:1043-1059.
- Balazs G.H. & D.M. Ellis. 2000. Satellite telemetry of migrant male and female green turtles breeding in the Hawaiian Islands. In: F.A. Abreu-Grobois, R. Briseno, R. Marquiez & L. Sarti (Comps.). Proc. 18th Annual Symposium on Sea Turtle Biology and Conservation. NOAA Technical Memorandum NMFS-SEFSC 436, pp. 281-283.
- Balazs G.H., R.K. Miya & S.C. Beavers. 1996. Procedures to attach a satellite transmitter to the carapace of an adult green turtle, *Chelonia mydas*. In: J.A. Keinath, D.E. Barnard, J.A. Musick & B.A. Bell (Comps.). Proceedings of the Fifteenth Annual Symposium on Sea Turtle Biology and Conservation, February 20-25, 1995, Hilton Head, South Carolina . U.S. Department of Commerce NOAA Technical Memorandum NMFS-SEFSC-387, pp. 21-26.
- Blumenthal, J.M., J.L. Solomon, C.D. Bell, T.J. Austin, G. Ebanks-Petrie, M.S. Coyne, A.C. Broderick & B.J. Godley. 2006. Satellite tracking highlights the need for international cooperation in marine turtle management. Endangered Species Research 2:51-61.
- Chaloupka M., D. Parker & G. Balazs. 2004. Modelling post-release mortality of loggerhead sea turtles exposed to the Hawaii-based pelagic longline fishery. Marine Ecology Progress Series 280:285-293.
- Cheng I.J. 2000. Post-nesting migrations of green turtles (*Chelonia mydas*) at Wan-An Island, Penghu Archipelago, Taiwan. Marine Biology 137:747-754.
- CLS-America, INC. 2007. Argos user's manual. Collecte Localisation Satellites, Sainte-Agne, France, pp. 1–55.
- Craig, P., D. Parker, R. Brainard, M. Rice & G. Balazs. 2004. Migrations of green turtles in the central South Pacific. Biological Conservation 116:433-438.
- Dethmers K.M., D. Broderick, C. Moritz, N.N. Fitzsimmons, C.J. Limpus, S. Lavery, S. Whiting, M. Guinea, R.I.T. Prince & R. Kennett. 2006. The genetic structure of Australasian green turtles (*Chelonia mydas*): exploring the geographical scale of genetic exchange. Molecular Ecology 15:3931-3946.
- Document. 2002. Memorandum of agreement between the government of the Republic of the Philippines and the government of Malaysia on the establishment of the Turtle Island Heritage Protected Area. Journal of International Wildlife Law Policy 5:157-161.
- Hatase, H., K.Sato, M. Yamaguchi, K. Takahashi & K. Tsukamoto. 2006. Individual variation in feeding habitat use by adult female green sea turtles (*Chelonia mydas*): are they obligately neritic herbivores? Oecologiea 149: 52-64.

- 9
- Hatase, H., N. Takai, Y. Matsuzawa, W. Sakamoto, K. Omuta, K. Goto, N. Arai & T. Fujiwara. 2002. Sizerelated differences in feeding habitat use of adult female loggerhead turtles *Caretta caretta* around Japan determined by stable isotope analyses and satellite telemetry. Marine Ecology Progress Series 233:273-281.
- Hays, G.C., A.C. Broderick, B.J. Godley, P. Luschi & W.J. Nichols. 2003. Satellite telemetry suggests high levels of fishing-induced mortality in marine turtles. Marine Ecology Progress Series 262:305-309.
- Kennett, R., N. Munungurritj & D. Yunupingu. 2004. Migration patterns of marine turtles in the Gulf of Carpentaria, northern Australia: implications for Aboriginal management. Wildlife Research 31:241-248.
- Kolinski, S.P. 1995. Migrations of the green turtle, *Chelonia mydas*, breeding in Yap State, Federated States of Micronesia. Micronesica 28:1-8.
- Lessa, W.A. 1984. Sea turtles and ritual: conservation in the Caroline Islands. In: B. Gunda (Ed.). The Fishing Culture of the World: Studies in Ethnology, Cultural Ecology and Folklore. Budapest, Akadémiai Kiadó, pp. 1183-1201.
- Limpus, C.J. & D.J. Limpus. 2001. The loggerhead turtle, *Caretta caretta*, in Queensland: breeding migrations and fidelity to a warm temperate feeding area. Chelonian Conservation Biology 4:142-153.
- Limpus, C.J., J.D. Miller, C.J. Parmenter, D. Reimer, N. Mclachlan & R. Webb. 1992. Migration of green (*Chelonia mydas*) and loggerhead (*Caretta caretta*) turtles to and from eastern Australian rookeries. Wildlife Research 19:347-358.
- Luschi, P., G.C. Hays & F. Papi. 2003. A review of long-distance movements by marine turtles, and the possible role of ocean currents. Oikos 103:293-302.
- Miyawaki, I., N. Kamezaki & S. Kolinski. 2000. Natural history notes: a migration record of a green turtle from Yap Islands to Muroto, Kochi Prefecture, Japan. Umigame Newsletter of Japan 45:13.
- Parker D.M., G.H. Balazs, C.S. King, L. Katahira & W. Gilmartin. 2009. Short-range movements of hawksbill turtles (Eretmochelys imbricata) from nesting to foraging areas within the Hawaiian Islands. Pacfic Science 63(3): 371-382.
- Polovina, J., G.H. Balazs, E.A. Howell, D.M. Parker, M.P. Seki & P.H. Dutton. 2004. Forage and migration habitat of loggerhead (*Caretta caretta*) and olive ridley (*Lepidochelys olivacea*) sea turtles in the central North Pacific Ocean. Fisheries Oceanography 13:36-51.
- Polovina, J, I. Ushida, G. Balazs, E.A. Howell, D. Parker & P. Dutton. 2006. The Kuroshio extension bifurcation region: a pelagic hotspot for juvenile loggerhead sea turtles. Deep-Sea Research II 53:326-339.
- Shaver, D. J., K. M. Hart, I. Fujisaki, C. Rubio, A. R. Sartain, J. Pena, P. M. Burchfield, D. Gomez Gamez & J. Ortiz. 2013. Foraging area fidelity for Kemp's ridleys in the Gulf of Mexico. Ecology and Evolution 3(7): 2002–2012.
- Whiting, S.D., J.L. Long & M. Coyne. 2007. Migration routes and foraging behavior of olive ridley turtles *Lepidochelys olivacea* in northern Australia. Endangered Species Research 3:1-9.

Received 13 July 2014, revised 07 Nov 2014.